Fiscal Year 2023 U.S. West Coast Expeditions Overview (EX-22-08, EX-22-09, EX-23-01, EX-23-02)



OVERVIEW

From October 2022 through April 2023, NOAA and partners will conduct a series of telepresence-enabled ocean exploration expeditions on NOAA Ship Okeanos Explorer to improve knowledge about unexplored and poorly understood deepwater areas of the U.S. West Coast from Southern California to Washington. Data collected will establish a baseline in these areas to catalyze further exploration, research, and management activities.

Geologically, the deep waters off the West Coast feature a convergent plate boundary, volcanism, and hydrothermal vents. Biologically, they contain a variety of marine life supported by an abundance of hard substrate as well as hydrothermal vents. In addition, these waters provide a known migration corridor for species such as tuna, sharks, and whales. Because of its active geological features, rich biodiversity, and proximity to the coastline, scientists have




Anticipated extent of the operating area for the four West Coast expeditions (EX-22-08, EX-22-09, EX-23-01, EX-23-02). These expeditions will provide high-resolution information about seafloor features and associated marine habitats and an opportunity for scientists, students, and managers to engage in exploration of largely unknown areas in real time.


been studying these deep waters for decades. Nevertheless, there is still much to be learned about the deep-ocean environment in this region and its geological and biological systems and how they influence each other.

As we increasingly look to the deep ocean for the resources it holds and the services it can provide, more data are needed so we can sustainably manage and protect it. There's a lot of ocean to explore, but exploration in one area can help us better understand similar habitats in other areas and the biodiversity and ecological processes that these habitats support. Exploration also contributes to our understanding of the geological history and processes, including geohazards, of the planet as a whole. The West Coast series of expeditions will contribute to a multiyear, multipartner cooperative research campaign in deepwater areas of California, Oregon, and Washington, including the continental shelf and slope. Data and information collected during the EXpanding Pacific Research and Exploration of Submerged Systems (EXPRESS) campaign are intended to guide wise use of living marine resources and habitats, inform ocean energy and mineral resource decisions, and improve offshore hazard assessments. EXPRESS builds on the momentum of past U.S. campaigns and international initiatives to support ecosystem-based management of marine resources and technologies and also provides an opportunity to highlight the uniqueness and importance of deepwater environments.

Collectively, these expeditions will use the ship's deepwater acoustic systems (Kongsberg EM 304 multibeam sonar, Simrad EK60 and EK80 split-beam fisheries sonars, Knudsen 3260 chirp sub-bottom profiler sonar, and Teledyne acoustic Doppler current profiler), NOAA Ocean Exploration's dual-bodied deepwater remotely operated vehicle (ROV) system, University of Southern Mississippi's autonomous underwater vehicles (AUVs) *Eagle Ray* and *Mola Mola*, and a high-bandwidth satellite connection for real-time ship-to-shore communications. Conductivity, temperature, and depth (CTD) rosette operations are also expected.



Map of Santa Cruz Canyon off the coast of California produced using data collected during the NOAA Ship *Okeanos Explorer* California Shakedown Cruise 2011.



Heterochone sp. glass sponges seen growing on a vertical rock face with shrimp and crab associates in the Cordell Bank National Marine Sanctuary off California during the Surveying Deep-Sea Corals, Sponges, and Fish Habitat expedition in 2019.

The ROVs will be used for high-resolution visual surveys of water column and seafloor habitats as well as biological and geological sampling. The AUVs will be used to collect high-resolution mapping data and to conduct visual surveys.

PLANNED EXPEDITIONS

NOAA and partners will conduct four telepresence-enabled expeditions along the U.S. West Coast in support of EXPRESS during Fiscal Year 2023. Live video and data from the ROV dives and multibeam sonar mapping operations will be shared in real time with shore-based participants and the public. Expedition numbers, ports of call, and operational modes are as follows:

- EX-22-08: October 2022, San Diego, California, to San Diego, California ROV and mapping expedition to explore Southern California deepwater areas.
- EX-22-09: November 2022, San Diego, California, to San Francisco, California Mapping and AUV expedition to collect acoustic data of seafloor and sub-seafloor geomorphology and test a concept of operations for using AUVs.
- EX-23-01: March 2023, San Francisco, California, to San Francisco, California Mapping shakedown expedition to test



Whale fall explored during a 2019 expedition on Exploration Vessel *Nautilus* in the Monterey Bay National Marine Sanctuary off California. *Image courtesy of OET/NOAA*.



Bamboo coral seen off the Oregon coast during a 2016 expedition on Exploration Vessel *Nautilus*. *Image courtesy of OET/NOAA*.

mapping systems and collect acoustic data of seafloor and sub-seafloor geomorphology in deep water around San Francisco.

• **EX-23-02:** April 2023, San Francisco, California, to Seattle, Washington ROV shakedown expedition and West Coast deepwater exploration.

In addition to improving fundamental understanding of the region, mapping data collected during these expeditions will inform ROV dive planning. ROV dives from 250 to 6,000 meters in depth are expected to explore deep-sea coral and sponge habitats, potential hydrothermal vent and fracture zones (and related geohazards), and the water column.

NOAA will incorporate the results of the 2021, 2022, and 2023 calls for input and priorities from resource managers to establish expedition objectives and refine the operating areas. In the months leading up to the ROV expeditions, collaborative dive planning calls will be held to discuss specific dive targets.


GOALS

NOAA priorities for the deep waters of the U.S. West Coast combine science, education, outreach, and open data to provide a better understanding of this important marine region. Specific goals include:

- Improve knowledge of unexplored deepwater areas along the U.S. West Coast to inform management needs for sensitive habitats, geological features, and potential resources.
- Locate and characterize deep-sea coral, sponge, and hydrothermal communities.
- Collect high-resolution bathymetry in areas with no or low-quality sonar data to extend bathymetric mapping coverage in support of the National Strategy for Mapping, Exploring, and Characterizing the United States Exclusive Economic Zone and Seabed 2030.
- Ground truth existing bathymetric data, habitat suitability models, seafloor composition models, and inferred vent sites.



A methane seep with two forms of methane — gas (bubbles) and solid (hydrate, methane frozen in water) seen in Astoria Canyon off the Oregon coast during a 2016 expedition on Exploration Vessel *Nautilus*. *Image courtesy of OET/NOAA*.



Hydrothermal vents explored during a 2019 expedition to Gorda Ridge off the California Coast on Exploration Vessel *Nautilus*. *Image courtesy of OET/NOAA*.

- Characterize water column habitats using acoustics, visual observations, and emerging technologies.
- Collect data to enhance predictive capabilities for vulnerable marine habitats, seafloor composition, seamount formation, plate tectonics, hydrothermal vents, critical minerals, and submarine geohazards.
- Investigate biogeographic patterns of deep-sea ecosystems and connectivity for use in broader comparisons of deepwater habitats throughout the Pacific basin.
- Map, survey, and sample geological features, including convergent plate boundaries, hydrothermal vents, extinct polymetallic sulfide systems, and fracture and fault zones to better understand the geological context of the region and improve knowledge of past and potential future geohazards (e.g., large magnitude, repeating earthquakes along the West Coast).

• Engage a broad spectrum of the scientific community and public in telepresence-based exploration and provide publicly accessible data and information products to spur further exploration, research, and management activities.

HOW TO GET INVOLVED

NOAA Ocean Exploration is currently building a core team of scientists to actively participate in the U.S. West Coast expeditions. These scientists will work from shore as full members of the science team. Shoreside team members participate in the expedition by standing watch during ROV dives, reviewing the latest data coming off the ship, and providing input into a standard suite of products and the day-to-day operations of the ship. This core team is expected to 1) represent the broad interests of the marine science community, 2) contribute to real-time annotation and data logging, and 3) help identify and engage additional shore-based explorers to contribute to the mission. This team will be complemented by these other shoreside scientists, including those with dive-specific expertise.

Information about *Okeanos Explorer's* capabilities (pdf) and how to participate in expeditions is available on the NOAA Ocean Exploration website. Individuals interested in actively participating and receiving updates about this series of expeditions should request a collaboration tools account. For expeditions in 2023 (starting with EX-23-01), requests for collaboration tools must be resubmitted to actively participate and receive updates.

If you are interested in discussing specific details or have questions about the West Coast series of expeditions, please contact:

Kimberly Galvez

Expedition Manager kimberly.galvez@noaa.gov

Thomas Morrow

EX-22-08 Expedition Coordinator thomas.morrow@noaa.gov

Shannon Hoy

EX-22-09 Expedition Coordinator shannon.hoy@noaa.gov

By leading national efforts to explore our ocean and making ocean exploration more accessible, NOAA Ocean Exploration is filling gaps in the basic understanding of U.S. deep waters and seafloor. This work provides critical deep-ocean data, information, and awareness needed to maintain the health of our ocean, sustainably manage our marine resources, accelerate economies, and build a better appreciation of the value and importance of the ocean in our everyday lives.

